Discovering the Beauty of Patagonia: North vs South

Patagonia, a vast region located at the southern end of South America, holds breathtaking landscapes that have captured the hearts of adventurers and nature enthusiasts around the world. With its diverse ecosystems, pristine wilderness, and unique wildlife, this region offers an experience like no other. In this article, we will explore the wonders of Patagonia, both in the north and south, to help you plan your next unforgettable journey.

The Beauty of Patagonia: North


When people think of Patagonia, they often envision the majestic peaks of the Andes Mountains, and rightfully so. In the northern part of Patagonia, you will find a spectacular blend of snow-capped mountains, emerald lakes, and vast forests that stretch as far as the eye can see. This is the perfect destination for hikers, mountaineers, and those seeking solitude in the wilderness.

One of the crown jewels of the North Patagonia region is the picturesque Lake District. This area is characterized by a chain of mesmerizing lakes, surrounded by rugged mountains and quaint towns. Bariloche, nestled on the shores of Nahuel Huapi Lake, is a popular destination known for its Swiss-style architecture, delicious chocolate, and outdoor adventure opportunities. From trekking through national parks to skiing in the winter, the possibilities for exploration are endless.

Patagonia (Patagonia North, Patagonia South): The Andes - A Guide for Climbers and Skiers

by John Biggar(Kindle Edition)

★ ★ ★ ★ ★ 5 out of 5



Language : English File size : 54403 KB Text-to-Speech : Enabled Screen Reader : Supported Enhanced typesetting: Enabled Word Wise : Enabled Print length : 273 pages Paperback : 111 pages Item Weight : 7.7 ounces

Dimensions : 6 x 0.27 x 9 inches



Further north, you will encounter the iconic Perito Moreno Glacier. This colossal glacier, located within Los Glaciares National Park, is a sight that will leave you in awe. Witness massive chunks of ice calving into the turquoise waters below or take a boat tour to get up close to this magnificent natural wonder. The Glacier National Park also offers many hiking trails, allowing visitors to immerse themselves in the glacial landscapes.

The Beauty of Patagonia: South

As you make your way down to the southern part of Patagonia, you will be greeted by a different set of landscapes and experiences. Here, the vastness of the plains, windswept steppes, and rugged fjords dominate the scenery. This is where true explorers can encounter the untamed wilderness and get a glimpse of what it's like to be in the edge of the world.


One of the highlights of South Patagonia is the awe-inspiring Torres del Paine National Park. Known for its towering granite peaks, azure lakes, and vast glaciers, this park is a paradise for hikers and nature lovers. The famous W Trek and the Circuit Trek offer unparalleled opportunities to immerse yourself in the

stunning surroundings and witness the park's abundant wildlife, including guanacos, condors, and elusive pumas.

Another iconic feature of South Patagonia is Cape Horn, the southernmost tip of the continent. This legendary cape has long captivated the imagination of sailors and explorers. Strong winds, treacherous seas, and dramatic cliffs characterize this remote location. If weather permits, consider taking a boat tour to witness this mythical landmark yourself and learn about its historical significance.

Whether you venture into the North or South Patagonia, you will be rewarded with unforgettable memories and a deep appreciation for the raw beauty this region has to offer. From the towering peaks of the Andes to the sheer wilderness of the southern plains, Patagonia never fails to enthrall its visitors.

So pack your bags, put on your hiking boots, and embark on an extraordinary journey to discover the magic of Patagonia. The untamed wilderness is waiting to be explored, and the memories you create there will last a lifetime.



Patagonia (Patagonia North, Patagonia South): The Andes - A Guide for Climbers and Skiers

by John Biggar(Kindle Edition)

★ ★ ★ ★ ★ 5 out of 5

Item Weight

Language : English File size : 54403 KB Text-to-Speech : Enabled Screen Reader : Supported Enhanced typesetting: Enabled Word Wise : Enabled Print length : 273 pages Paperback : 111 pages

Dimensions : 6 x 0.27 x 9 inches

: 7.7 ounces



'The Andes - A Guide for Climbers' is the only comprehensive guidebook about the peaks of the Andes.


This is the 5th English edition of the only complete guidebook to the peaks of the Andes. It covers many areas not described in any other source. Previous editions have been translated into French, Spanish, Polish and Czech. The author, John Biggar, is a very experienced high-altitude mountaineer who has been climbing and skiing in the Andes for 30 years and has made ascents of over 350 peaks higher than 5000m. The 5th edition includes route information for all 100 of the major 6000m mountains, plus over 300 other peaks. With over 200 diagrams, 270 photos and 80 maps it also gives the best ski-mountaineering peaks in over 10 areas across 5 countries.

Because an unforgettable journey starts with a thorough preparation, find out everything you need to know about climbing and skiing the Andes in this guide!

ABOUT THE AUTHOR


John Biggar is a professional mountaineering instructor based in Castle Douglas, Kirkcudbrightshire, Scotland. His first publication was an internal report for the nuclear physics department at Edinburgh University, entitled "Anisotropies in the Sequential Break-up of Li6". Since those days John has done little nuclear physics but has been climbing and ski-mountaineering in the Andes a lot. He has climbed many of the highest peaks, including 19 of the 20 highest, made over 100 ascents of 6000m peaks, plus 180 ascents of Andean 5000m peaks. He has made first ascents of six 6000m peaks and also made the first ski descent of Domuyo, the highest peak in Patagonia. A professional mountaineering instructor,

he runs a business which specialises in mountaineering, skiing and skimountaineering expeditions to South America.



Unmasking the Enigma: A Colliding World of Bartleby and Benito Cereno in Dover Thrift Editions

When it comes to classic literary works, Dover Thrift Editions has established itself as a reliable source for readers across the world. Two of its acclaimed publications,...



Critical Digital Pedagogy Collection: Revolutionizing Education in the Digital Age

In today's rapidly evolving digital landscape, education has been greatly impacted by the emergence of new technologies and pedagogical approaches. Critical Digital...



The Diary Of Cruise Ship Speaker: An Unforgettable Adventure On The High Seas

Embark on an incredible journey filled with captivating stories, aweinspiring destinations, and unforgettable adventures. Welcome to the diary of a cruise ship...



Best Rail Trails Illinois: Discover the Perfect Trails for Outdoor Adventures

If you're an outdoor enthusiast looking for a thrilling adventure in Illinois, look no further than the state's incredible rail trails. These former rail lines, converted...



Child Exploitation: A Historical Overview And Present Situation

Child exploitation is a grave issue that has plagued societies throughout history. The abuse, mistreatment, and exploitation of children in various forms...



The Untold Story Of The 1909 Expedition To Find The Legendary Ark Of The

Deep within the realms of legends and mythology lies the mysterious Ark of the Covenant. Legends say that it holds immense power and is said to be a divine testament of an...



Through The Looking Glass - A Wonderland Adventure

Lewis Carroll, the pen name of Charles Lutwidge Dodgson, took us on an unforgettable journey down the rabbit hole with his iconic novel...



Advances In Food Producing Systems For Arid And Semiarid Lands

In the face of global warming and the increasing scarcity of water resources, food production in arid and semiarid lands has become a significant challenge. However, numerous...